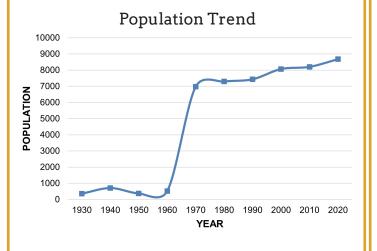
FORT MITCHELL

The City of Fort Mitchell was incorporated in 1910. The City was named after one of seven fortifications from the Civil War, "Fort Mitchel." However, the name "Fort Mitchell" was adopted as an oversight. Today, Fort Mitchell is primarily a residential suburban city with a small business district to serve the community.

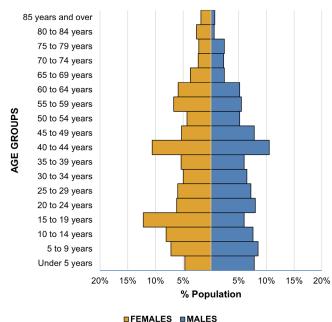
Population 2010

2020 % Change **Total Population** 6.42% 8,177 8,702

Average Household Size 2.34 4.27% 2.44



Population Pyramid (2021)



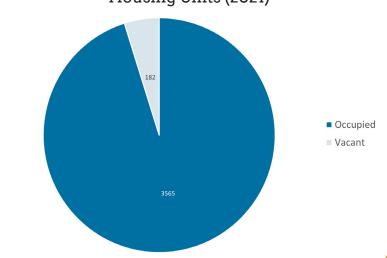
Land Area (2021) Total (acres)

Persons Per Acre

1,992.11 4.37 **Vacant Units Occupied Units**

Housing 2010 2020 % Change **Total Housing Units** 3,746 0.02% 3.747 259 182 -29.73% 3,565 2.24% 3.487

Housing Units (2021)



Cincinnati MSA

2010 2020 % Change 2,130,151 2,256,884 5.95%

Kentucky

2010 2020 % Change **Total Population** 4,339,367 4,505,836 3.84%



Total Population



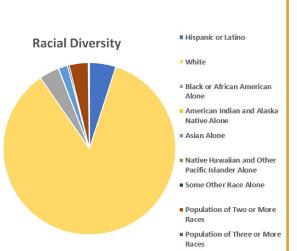
U.S. Census Bureau | datacommons.org | http://www.fortmitchell.com/

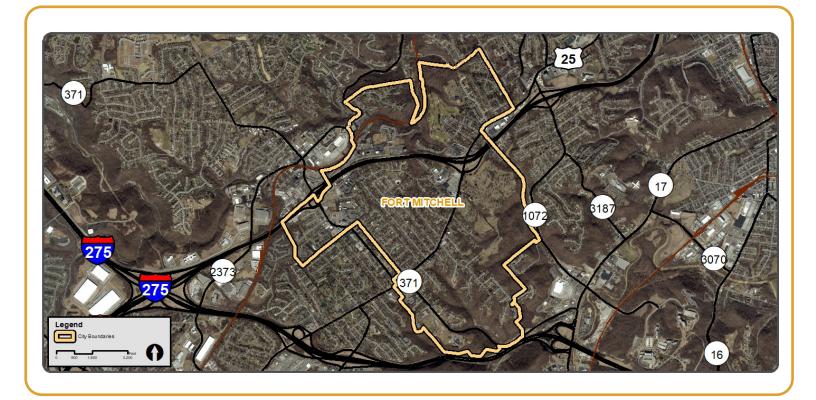
FORT MITCHELL

2355 Dixie Highway Fort Mitchell, KY 41017 | Phone: 859.331.1212 | http://www.fortmitchell.com/

Diversity

	Population	Percent of Population
Total Population	8,702	100.00%
Hispanic or Latino	433	4.98%
White	7,432	85.41%
Black or African American Alone	327	3.76%
American Indian and Alaska Native Alone	4	0.05%
Asian Alone	148	1.70%
Native Hawaiian and Other Pacific Islander Alone	1	0.01%
Some Other Race Alone	28	0.32%
Population of Two or More Races	312	3.59%
Population of Three or More Races	17	0.20%





Land Area (2021) 1,992.11 Total (acres) 4.37 **Persons Per Acre**