## INDEPENDENCE

5409 Madison Pike Independence, KY 41051 | Phone: 859.356.5302 | http://www.cityofindependence.org/

The City of Independence was originally named Crewitts Creek. "Independence" came from the Campbell County split leading to the creation of Kenton County. The City was incorporated in 1842, encompassing only the block around the Kenton County Courthouse. Today, Independence is one of the largest cities in the County.

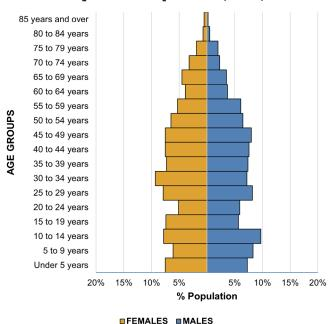
#### **Population** 2010 2020 % Change **Total Population** 22,975 28,676 24.81% Average Household Size 2.74 2.90 5.84% Population Trend 35000 30000 25000 **POPULATION** 20000 15000 10000

#### Population Pyramid (2021)

**YEAR** 

1970 1980 1990 2000 2010 2020

1960



Land Area (2021) Total (acres)

**Persons Per Acre** 

5000

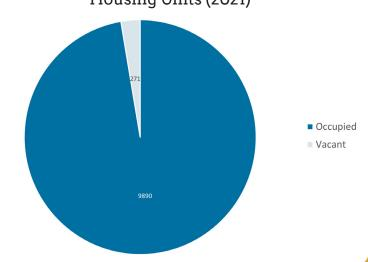
1930

1940 1950

11,438.17 2.51

Total Housing Units	Housing 2010 8,889	<b>2020</b> 10,161	% Change 14.31%
Vacant Units	507	271	-46.55%
Occupied Units	8,382	9,890	17.99%

Housing Units (2021)



Cincinnati MSA 2010 2020 % Change **Total Population** 2,130,151 2,256,884 5.95%

Kentucky 2010 2020 % Change **Total Population** 4,339,367 4,505,836 3.84%





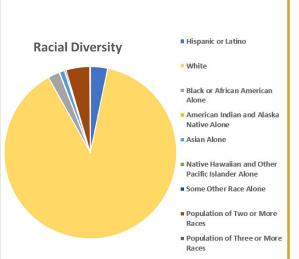
U.S. Census Bureau | datacommons.org | http://www.cityofindependence.org/

# INDEPENDENCE

5409 Madison Pike Independence, KY 41051 | Phone: 859.356.5302 | http://www.cityofindependence.org/

### **Diversity**

	Diversity		
	Population	Percent of Population	
Total Population	28,676	100.00%	
Hispanic or Latino	928	3.24%	
White	25,432	88.69%	
Black or African American Alone	621	2.17%	
American Indian and Alaska Native Alone	25	0.09%	
Asian Alone	271	0.95%	
Native Hawaiian and Other Pacific Islander Alone	18	0.06%	
Some Other Race Alone	74	0.26%	
Population of Two or More Races	1,276	4.45%	
Population of Three or More Races	30	0.10%	





Land Area (2021) acres) 11,438.17 Total (acres) 2.51 **Persons Per Acre** 

Sources:

U.S. Census Bureau | datacommons.org | http://www.cityofindependence.org/